

Serena McIlwain, Secretary Suzanne E. Dorsey, Deputy Secretary Adam Ortiz, Deputy Secretary

April 11, 2025

Mr. Joshua Kurtz, Secretary Maryland Department of Natural Resources Tawes State Office Building 580 Taylor Avenue Annapolis, MD 21401

Dear Secretary Kurtz:

The Maryland Department of the Environment has determined by sampling of the water and appropriate investigation that the area described below complies with the standards for conditionally approved for shellfish harvesting. Therefore, pursuant to the Annotated Code of Maryland, Natural Resources Article § 4-742, MDE hereby reclassifies the area described below to conditionally approved for the harvesting of shellfish **effective April 28, 2025.** Please note that this reclassification does not change the Department of Natural Resources designation of the area described as an oyster sanctuary.

St. Mary's River, St. Mary's County (4aO)

All of the waters of St. Mary's River upstream of a line running in a northeasterly direction from a point of land (38°09'10.3" North Latitude, 76°27'24.3" West Longitude) on the western shore of the St. Mary's River to a point of land (38°12'29.0" North Latitude, 76°27'15.0" West Longitude) on the opposite shore, and all of the waters downstream of a line running in a northerly direction from a point of land (38° 12' 32.8" North Latitude, 76° 28' 12.4" West Longitude) on the western side of St. Mary's River to a point of land (38° 12' 43.5" North Latitude, 76° 28' 12.4" West Longitude) on the western shore of Tippity Witchy Island and then from a point of land (38° 12' 49.3" North Latitude, 76° 28' 05.3" West Longitude) on the eastern shore of Tippity Witchy Island and running in a easterly direction to a point of land (38° 12' 50.0" North Latitude, 76° 28' 00.4" West Longitude) on the eastern shore of the St. Mary's River.

The following areas will remain conditionally approved to shellfish harvesting:

St. Mary's River, St. Mary's County (4aD)

All of the waters of St. Mary's River upstream of a line running in a northwesterly direction from a point of land (38°10'57.2" North Latitude, 76°26'02.0" West Longitude) on the eastern shore of the St. Mary's River to a point of land (38°11'07.5" North Latitude, 76°26'36.7" West Longitude) on the opposite shore, and all of the waters downstream of a line running in a northeasterly direction from a point of land (38°09'10.3" North Latitude, 76°27'24.3" West Longitude) on the western shore of the St. Mary's River to a point of land (38°12'29.0" North Latitude, 76°27'15.0" West Longitude) on the opposite shore.

Effective Date: October 15, 1987

Continued Date: October 17, 2011, May 30, 2022, July 31, 2023, and April 28, 2025

The following areas will remain restricted to shellfish harvesting:

St. Mary's River, St. Mary's County (4aO)

All of the waters of the St. Mary's River upstream of a line running in a northerly direction from a point of land (38° 12' 32.8" North Latitude, 76° 28' 12.4" West Longitude) on the western side of St. Mary's River to a point of land (38° 12' 43.5" North Latitude, 76° 28' 12.4" West Longitude) on the western shore of Tippity Witchy Island and then from a point of land (38° 12' 49.3" North Latitude, 76° 28' 05.3" West Longitude) on the eastern shore of Tippity Witchy Island and running in a slight southeasterly direction to a point of land (38° 12' 50.0" North Latitude, 76° 28' 00.4" West Longitude) on the eastern shore of the St. Mary's River.

Effective Date: May 30, 2022

Continued Date: July 31, 2023, and April 28, 2025

A map of these areas is attached.

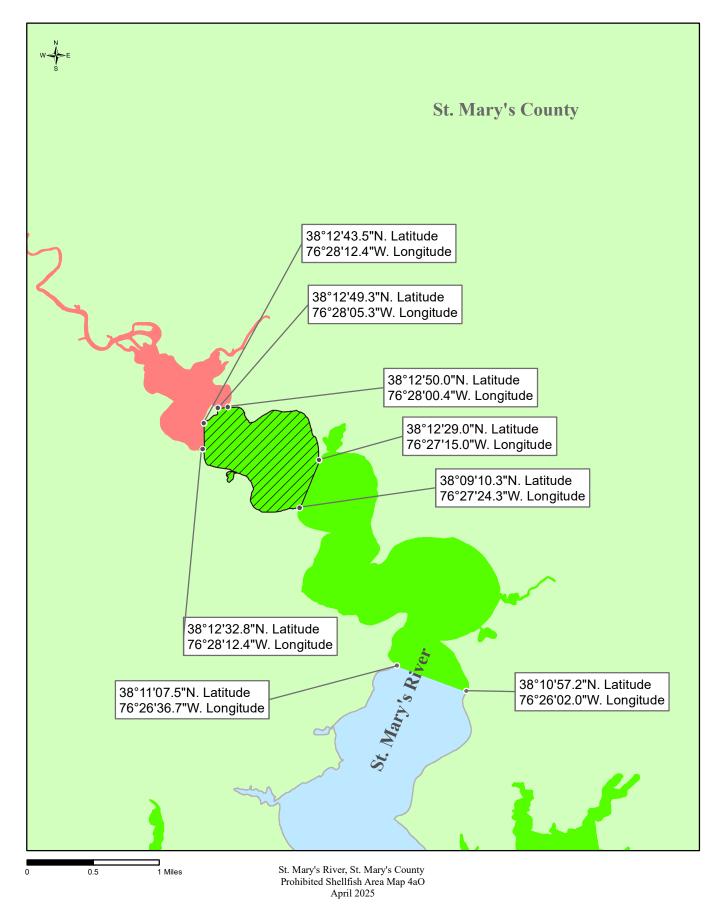
Sincerely,

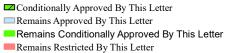
Matthew C. Rowe

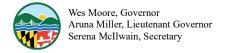
D. Lee Currey, Director Water and Science Administration

Attachment

cc: (see attached list)







CC List

- Mr. William Evans, MD Dept. of the Environment
- Ms. Kim Coulbourne, MDH, Division of Food Control
- Mr. Rusty McKay, Compliance Monitoring Division
- Ms. Allison O'Hanlon, Field Services Program
- Dr. Maureen Edwards, MDH Environmental Health Coordination
- Mr. Bill Sieling, Chesapeake Bay Seafood Industries Association
- Dr. Cliff Mitchell, MDH, Community Health Administration
- Ms. Patricia Vauls, MDH
- Ms. Amy Hontz, MDH, Division of Food Control
- Mr. John Hartline, Executive Director, Tri County Council for Southern Maryland
- Dr. Brian Callam, Director, Dept. of Natural Resources
- Honorable Peter F. Murphy, President, Board of Charles County Commissioners
- Major Melissa Scarborough, Maryland Natural Resources Police
- Honorable James Randy Guy, President, Board of St. Mary's County Commissioners
- Ms. Karen DeStefano, Maryland Natural Resources Police
- Ms. Ingrid Braun, Executive Secretary, Potomac R. Fisheries Commission
- Mr. Ronald Owens, Executive Secretary, Potomac R. Fisheries Commission
- Mr. Chris Judy, Fisheries Service
- Ms. Jodi Baxter, Fisheries Service
- Ms. Lisa Laschalt, Director, Environmental Health Division
- Ms. Heather Moritz, Director, Office of Environmental Health
- Mr. Walter R. Witt, Jr., Anne Arundel County Oyster Committee
- Mr. Dale S Dean, Calvert County Oyster Committee
- Mr. Hollice John Edward Lowe, Baltimore County Oyster Committee
- Mr. Harry White, Kent County Oyster Committee
- Mr. William Troy Wilkins, Queen Anne's County Oyster Committee
- Mr. Herman J. Harrison, Talbot County Oyster Committee
- Mr. Daniel Ralph Webster, Somerset County Oyster Committee
- Mr. Cody Paul, Dorchester County Oyster Committee
- Mr. Alan Keith Bradley, Wicomico County Oyster Committee
- Mr. Francis W. Kilinski, Charles County Oyster Committee
- Mr. Robert Howes, Anne Arundel County Oyster Committee
- Mr.Brian Hite, St. Mary's County Oyster Committee
- Mr. Joe Stine, Director, Charles Co. Watermen's Association
- Mr. Robert T. Brown, Sr., President, Maryland's Watermen's Associaton
- Mr. John F. Trossbach, Sr.
- Mr. John L. Trossbach, Jr.
- Mr .Kevin D. Lashley
- Mr. Henry C. Chase, Jr.
- Mr. Robert T. Brown, Sr.
- Mr. Robert L. Lumpkins