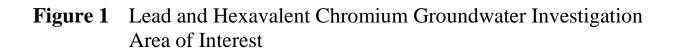
## **FIGURES**



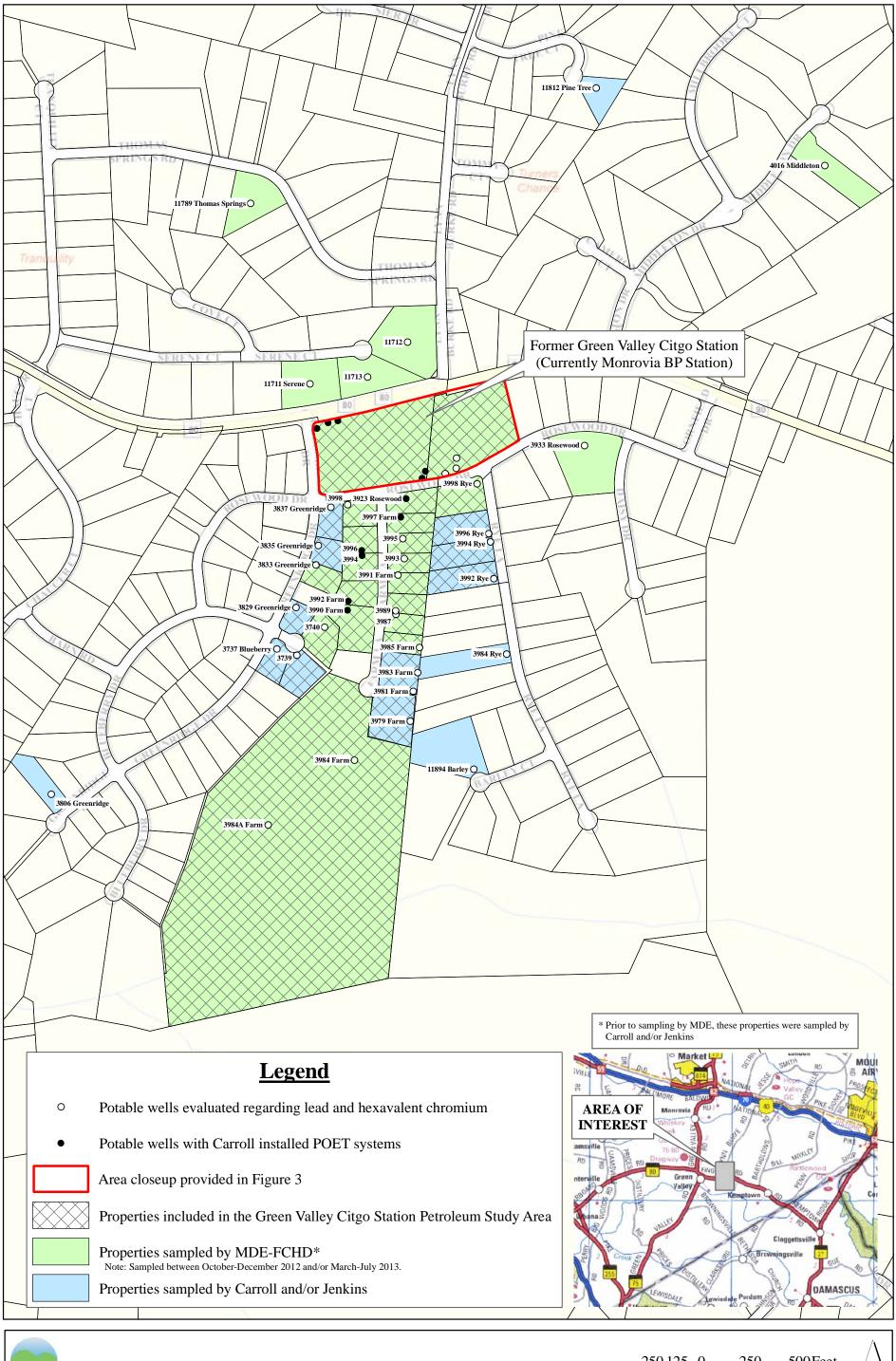
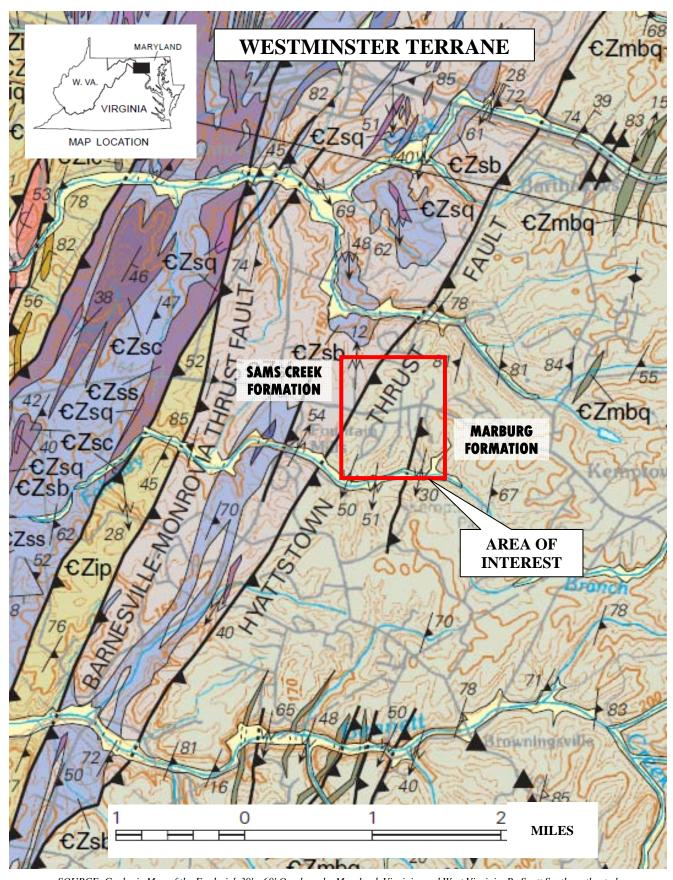


Figure 1. Lead and Hexavalent Chromium Groundwater Investigation Area of Interest Report of Results for Lead and Hexavalent Chromium Groundwater Investigation

250 125 0 250 500 Feet

N

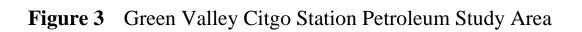
Figure 2	Portion of the Geologic Map for the Frederick Quadrangle



SOURCE: Geologic Map of the Frederick 30' x 60' Quadrangle, Maryland, Virginia, and West Virginia. By Scott Southworth, et al.



Figure 2. Portion of the Geologic Map for the Frederick Quadrangle. MDE Report of Results for Lead and Hexavalent Chromium Groundwater Investigation



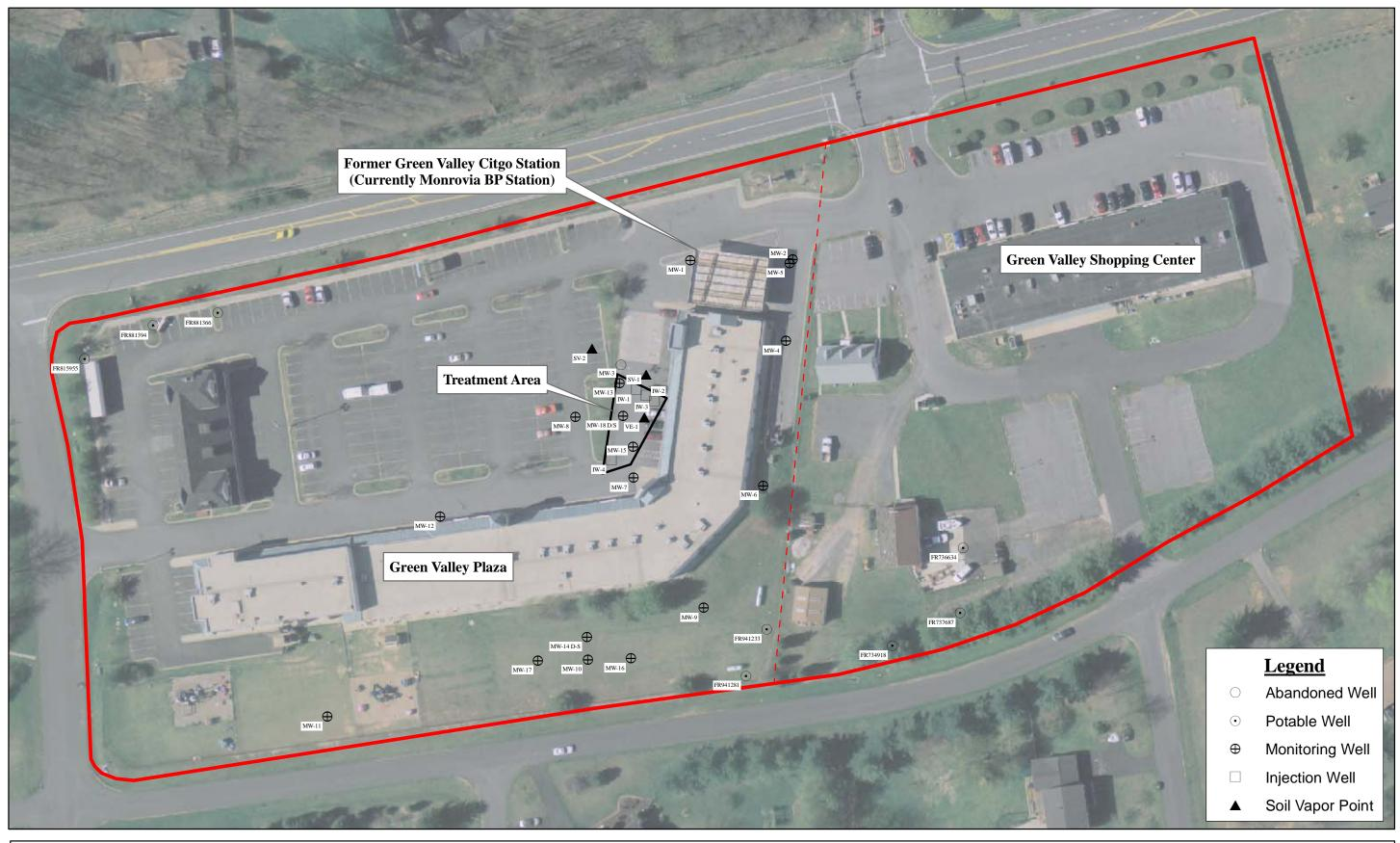




Figure 3. Green Valley Citgo Station Petroleum Study Area
Monitoring and Injection Well Network and Commercial Water Supply Wells
Report of Results for Lead and Hexavalent Chromium Groundwater Investigation

